TRANSPORTATION UPDATE

March 13, 2018



TRANSPORTATION FUNDING

- Other Local Option Sales Tax (OLOST) 30% Infrastructure
- Paving Fund
- Transportation Special Purpose Local Option Sales Tax (TSPLOST)
- GDOT Grants
- **LMIG**

RESURFACING

- ▶ Total miles of roads = 1,000 miles
- Expended since FY15
 - OLOST = \$2.6 million
 - Paving Fund = \$2.0 million
 - TSPLOST Discretionary = \$1.5 million
- Encumbered in FY18 = \$1.4 million
- ▶ TOTAL = \$7.5 million
 - Avg. cost/mile = \$160k-\$240k
 - Approximately 35–45 miles

RESURFACING CRITERIA

- Every 5 years, the Pavement Management System is updated
- ▶ Each street is evaluated and scored between 0-100
- List is prepared from the Pavement Management System scores based on available funding
- In-house inspectors verify condition of each street on the list
- Vendor under contract verifies the condition of each street on the list and provides a cost estimate
- Cost may vary for each street depending on the condition and width of street. Also, may vary based on the requirement for intersection tie-in, patching, raising valves/manholes/utilities, milling, etc.
- Currently, resurfacing streets scored in the low 30's

Transportation Projects

- Active Transportation Projects
 - 12 managed locally
 - 3 managed by GDOT
 - Talbotton Road \$36 million, Veterans
 Parkway North \$40 million, and US
 27/Custer Road Interchange \$20 million
- Active Bridge Projects = 3 managed locally
- Transportation Projects under Development = 20




















































- Five roadway intersection, with major conflict points
- Serves growing area of the city
- Roundabout will allow for continuous flow of traffic

















OTHER TRANSPORTATION PROJECTS UNDER CONSTRUCTION

- Riverwalk City Mills \$2 million
- Ft. Benning Road Streetscapes Shelby to Gate
- Ft. Benning Road/Brennan Road
- Ft. Benning Road Streetscapes Cusseta to Shelby
- MLK Jr. Trail
- Double Churches Park Parking Lot \$200,000

BRIDGES UNDER CONSTRUCTION

- Decatur Street to be determined
- Boxwood Blvd. to be determined
- Melrose Street to be determined

TRANSPORTATION PROJECTS recently completed

- Forrest Road Bridges
- Follow Trail (Phase I)
- Double Churches & Veterans Parkway Intersection Improvements
- Whittlesey Road

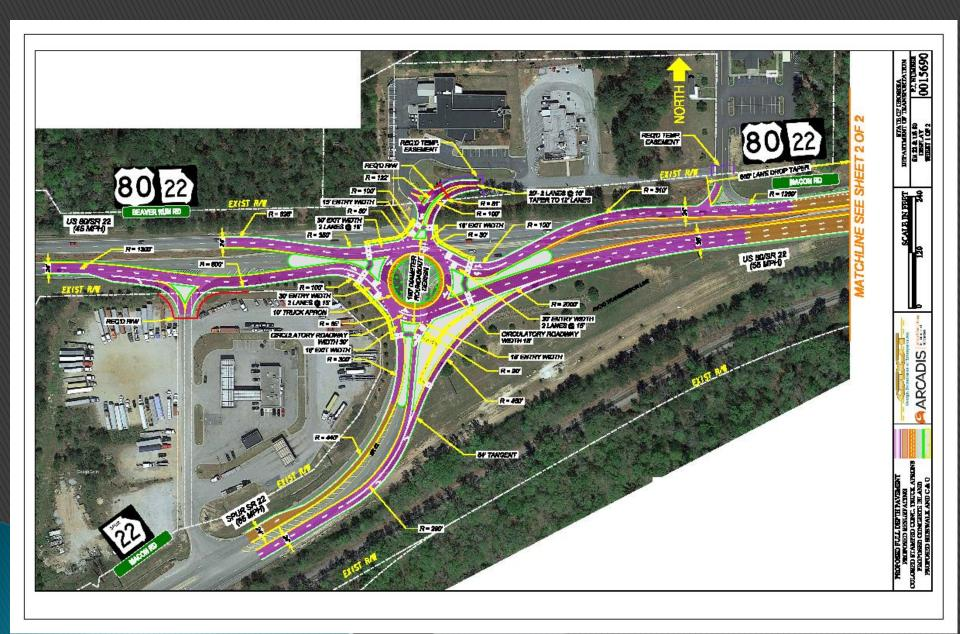
TRANSPORTATION PROJECTS UNDER DEVELOPMENT

- Williams Road to be determined
- Blackmon Road to be determined
- Forrest Road Phase II \$8 million
- Cusseta Road/Old Cusseta Road Roundabout to be determined
- Meritas Mills Drainage to be determined
- Whitesville Road/Double Churches Road \$3.5 million
- Benning Drive Bridge- \$1 million
- Linwood/6th Avenue Bridge \$4.2 million
- Williams Road/Fortson Road Roundabout \$1.5 million
- Liberty District Trail Connection to be determined

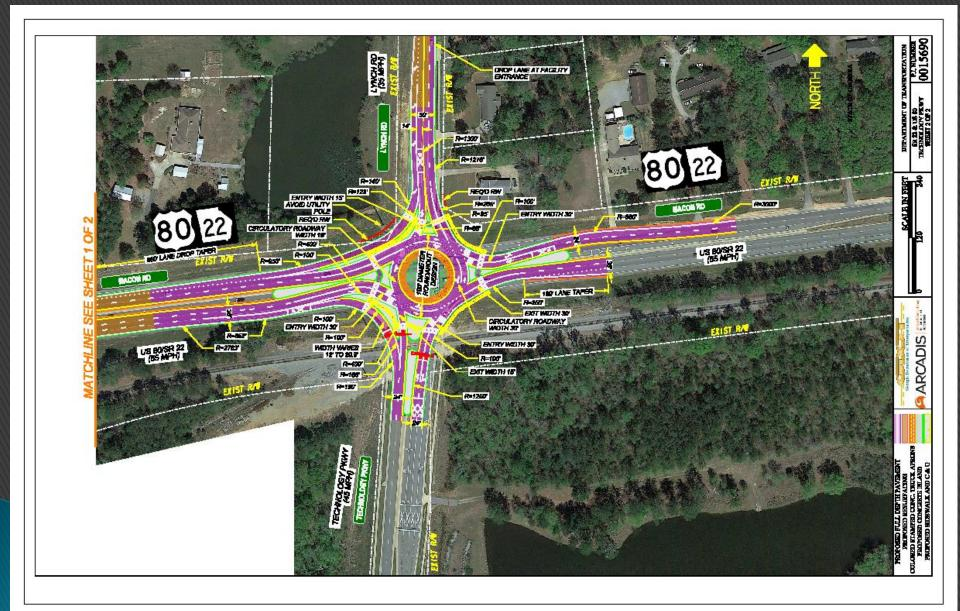
TRANSPORTATION PROJECTS UNDER DEVELOPMENT

- Reese Road Bridge at Cooper Creek \$2.5 million
- Claradon Avenue Bridge \$300,000
- 10th Street Plaza \$1.3 million
- Mott's Green Renovation \$1 million
- Victory Drive & 30th Avenue \$150,000
- Brown Ave/Cusseta Road/Andrews Road \$1.25 million
- Cusseta Road/23rd Avenue/Lumpkin Road \$1.25 million
- Buena Vista Spiderweb Intersection \$40 million
- Cusseta Road/I-185 Interchange \$58 million
- Buena Vista/I-185 Interchange \$47 million
- Infantry Road and Trail \$1.1 million

CONCEPT ONLY



CONCEPT ONLY



QUESTIONS